INDEX OF SHEETS

SHEET NO. 1 TITLE SHEET NO. DI-D2 DETAILS

SHEET NO. E1

SHEET NO. PI SIDEWALK PLAN AND PROFILE SHEET NO. LI LANDSCAPING PLAN

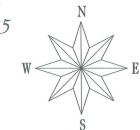
SHEET NO. C400

LANDSCAPING PLAN UTILITY PLAN

ELECTRICAL PLAN

SUI E. WASHINGION AVENUE - THE COSMI

CITY PROJECT NO. 11521 CITY CONTRACT NO. 7875 MUNIS NO. 11521



LAKE MENDOTA

PARK

NORTH
PARK

B B CLARKE
PARK

LAW PARK

LAW PARK

LAW PARK

CONSTRUCTION

PROJECT LOCATION -

PUBLIC IMPROVEMENT PROJECT APPROVED

MAY 2, 2017

BY THE COMMON COUNCIL OF MADISON, WISCONSIN

PUBLIC IMPROVEMENT DESIGN APPROVED BY:



3/4/18

City Engine

WATER AND STORM & SANITARY SEWERS DESIGNED BY:

SEE C400 SHEET

STREET DESIGNED BY:



ELECTRICAL DESIGNED BY



SINIATOR: CITY OF MADISON STREETS DIVIS

EXISTING STREET TREES SHALL BE PROTECTED. CONTRACTOR
SHALL INSTALL TREE PROTECTION FENCING IN THE AREA
BETWEEN THE CURB AND SIDEWALK AND EXTEND IT AT LEAST 5
FEET FROM BOTH SIDES OF THE TREE ALONG THE LENGTH OF
THE TERRACE. NO EXCAVATION IS PERMITTED WITHIN 5 FEET OF
THE OUTSIDE EDGE OF A TREE TRUNK. IF EXCAVATION WITHIN 5
FEET OF ANY TREE IS NECESSARY, CONTRACTOR SHALL CONTACT
CITY FORESTRY (266-4816) 48 HOURS PRIOR TO EXCAVATION TO
ASSESS THE IMPACT TO THE TREE AND ROOT SYSTEM. TREE
PRUNING SHALL BE COORDINATED WITH CITY FORESTRY PRIOR TO
THE START OF CONSTRUCTION. TREE PROTECTION SPECIFICATIONS
CAN BE FOUND IN SECTION 107.13 OF CITY OF MADISON STANDARD
SPECIFICATIONS FOR PUBLIC WORKS CONSTRUCTION
-HTTP://WWW.CITYOFMADISON.COM/BUSINESS/PW/DOCUMENTS/STDSPECS/2013/PARTI.PDF

CONTRACTOR SHALL CONTACT CITY FORESTRY BRAD HOFMANN BHOFMANN@CITYOFMADISON.COM OR 266-4816 AT LEAST ONE WEEK PRIOR TO PLANTING TO SCHEDULE INSPECTING THE NURSERY STOCK AND REVIEW PLANTING SPECIFICATIONS WITH THE LANDSCAPER.

ANY TREE REMOVALS THAT ARE REQUIRED FOR CONSTRUCTION WILL REQUIRE AT LEAST A 72 HOUR WAIT PERIOD BEFORE A TREE REMOVAL PERMIT CAN BE ISSUED BY FORESTRY, TO NOTIFY THE ALDER OF THE CHANGE IN THE TREE PLAN.

CONTRACTOR/DEVELOPER SHALL SUBMIT A TRAFFIC CONTROL PLAN
TO CITY TRAFFIC ENGINEERING AT LEAST 10 WORKING DAYS PRIOR
TO THE START OF WORK. WORK WITHIN THE RIGHT-OF-WAY SHALL
NOT BEGIN UNTIL THE TRAFFIC CONTROL PLAN IS APPROVED.

ANY PAVEMENT MARKINGS THAT ARE REMOVED OR DAMAGED SHALL BE REPLACED BY THE DEVELOPER/CONTRACTOR AS DIRECTED BY CITY TRAFFIC ENGINEERING.

ALL CURB & PAVEMENT WITHIN THE SOUTH LIVINGSTON ROW TO BE BY CITY PUBLIC PROJECT NUMBER 11599. THIS ALSO INCLUDES THE CURB BUMPOUT AND PAVEMENT WORK THAT TERMINATES ON E. MAIN ST. AT STA 18+42.

FURTHER DOWN E. MAIN ST., THE CURB FROM STA 18+90 TO STA 19+75 TO BE COMPLETED BY CITY PRIVATE PROJECT NO. 11521

SEVERAL CONSTRUCTION PROJECTS ARE TAKING PLACE AT THE SAME TIME ADJACENT TO PROJECT NO. 11521:

PROJECT NAME	PROJECT NO.	LOCATION RELATIVE TO 11521
S. LIVINGSTON ST.	CITY PUBLIC	ADJACENT CURB & PAVEMENT
RECONSTRUCTION	PROJECT NO. 11599	ON S. LIVINGSTON
819 E. WASHINGTON AVE	CITY PRIVATE	NEIGHBORING PROPERTY TO
SPARK PROJECT	PROJECT NO. 11520	THE NORTHEAST
CAPITAL EAST GARAGE	CITY PUBLIC	ACROSS E. MAIN ST.
	PROJECT NO. 1627	ACROSS S. LIVINGSTON AND
MG&E ROW &		OPPOSITE CORNER FROM S.
SITE WORK		LIVINGSTON ST. & E. MAIN ST.

COORDINATE WORK WITH NEIGHBORING CONSTRUCTION PROJECTS TO AVOID CONFLICTS.

ALL PAVEMENT WITHIN THE EAST MAIN STREET RIGHT-OF-WAY SHALL BE TYPE C PAVEMENT.

ALL PAVEMENT WITHIN THE EAST WASHINGTON AVENUE RIGHT-OF-WAY SHALL BE 10° DOWELED CONCRETE PAVEMENT.

ALL GUTTERS SHALL DRAIN WITH A MINIMUM GRADES OF 0.5% TOWARD STORM SEWER INLETS.

THE CROSS SLOPE OF SIDEWALKS AND BARRIER FREE SIDEWALK CURB
RAMPS SHALL BE 1.5%. THE LONGITUDINAL GRADE OF BARRIER
FREE SIDEWALK CURB RAMPS SHALL NOT EXCEED 8.33%. ALL SIDEWALK
RAMPS SHALL BE CONSTRUCTED ACCORDING TO S.D.D. 3.03. AT ALL
OTHER LOCATIONS THE LONGITUDINAL GRADE OF SIDEWALKS SHALL
NOT EXCEED 5.0 % OR THE ADJACENT STREET GRADE WHICHEVER
IS GREATER NOR BE LESS THAN 0.4% AND SHALL DRAIN TOWARD
STORM SEWER INLETS. SIDE SLOPES WITHIN TEN FEET OF A PUBLIC
SIDEWALK SHALL NOT EXCEED 4.00:1. ALL SIDEWALK AND SIDEWALK RAMP
ELEVATIONS AND GRADES SHALL BE FIELD VERIFIED AND SET TO COMPLY WITH
THE CITY OF MADISON STANDARD SPECIFICATIONS AND THE A.D.A. GUIDELINES.

POWER POLES AND OTHER OBSTRUCTIONS SHALL BE MOVED TO PROVIDE 2 FEET MINIMUM OF CLEAR DISTANCE FROM ANY FACE OF CURB OR EDGE OF SIDEWALK.

THERE MAY BE EXISTING UTILITIES OR OTHER FEATURES WHICH ARE EITHER NOT SHOWN OR SHOWN INCORRECTLY ON THIS PLAN. IT IS THE RESPONSIBILITY OF THE DEVELOPER TO LOCATE AND IDENTIFY ALL UTILITIES AND TOPOGRAPHY WHICH MAY AFFECT THE CONSTRUCTION OF THESE IMPROVEMENTS.

ALL PERMANENT SIGNING AND POSTING WILL BE DETERMINED AND PROVIDED BY THE TRAFFIC ENGINEERING DIVISION, FOLLOWING CONSTRUCTION OF THESE IMPROVEMENTS.

THE DEVELOPER SHALL PROVIDE, INSTALL AND MAINTAIN ALL STREET END BARRICADES, SIGNING AND TRAFFIC CONTROL, AS REQUIRED BY THE CITY TRAFFIC ENGINEER.

PAVEMENT SAWCUTS SHALL BE AS DIRECTED BY THE CITY CONSTRUCTION ENGINEER. SAWCUTS SHOWN ON THE PLAN ARE APPROXIMATE.

DAMAGE TO ANY EXISTING CURB, PAVEMENT, SIDEWALK, ETC. THAT IS TO REMAIN SHALL BE REPAIRED BY THE DEVELOPER/CONTRACTOR AS DIRECTED BY THE ENGINEER.

DEVELOPER/CONTRACTOR SHALL COORDINATE WITH ALL UTILITY COMPANIES TO ADJUST STRUCTURES, MANHOLES, HANDHOLES, ETC. AS NEEDED TO MATCH THE GRADE OF THE NEW PAVEMENT.

ANY WORK SHOWN ON THIS PLAN THAT IS OUTSIDE OF THE RIGHT-OF-WAY OR BEYOND THE LIMITS OF THIS PROJECT SHALL BE CONSIDERED APPROXIMATE AND NOT FOR CONSTRUCTION.

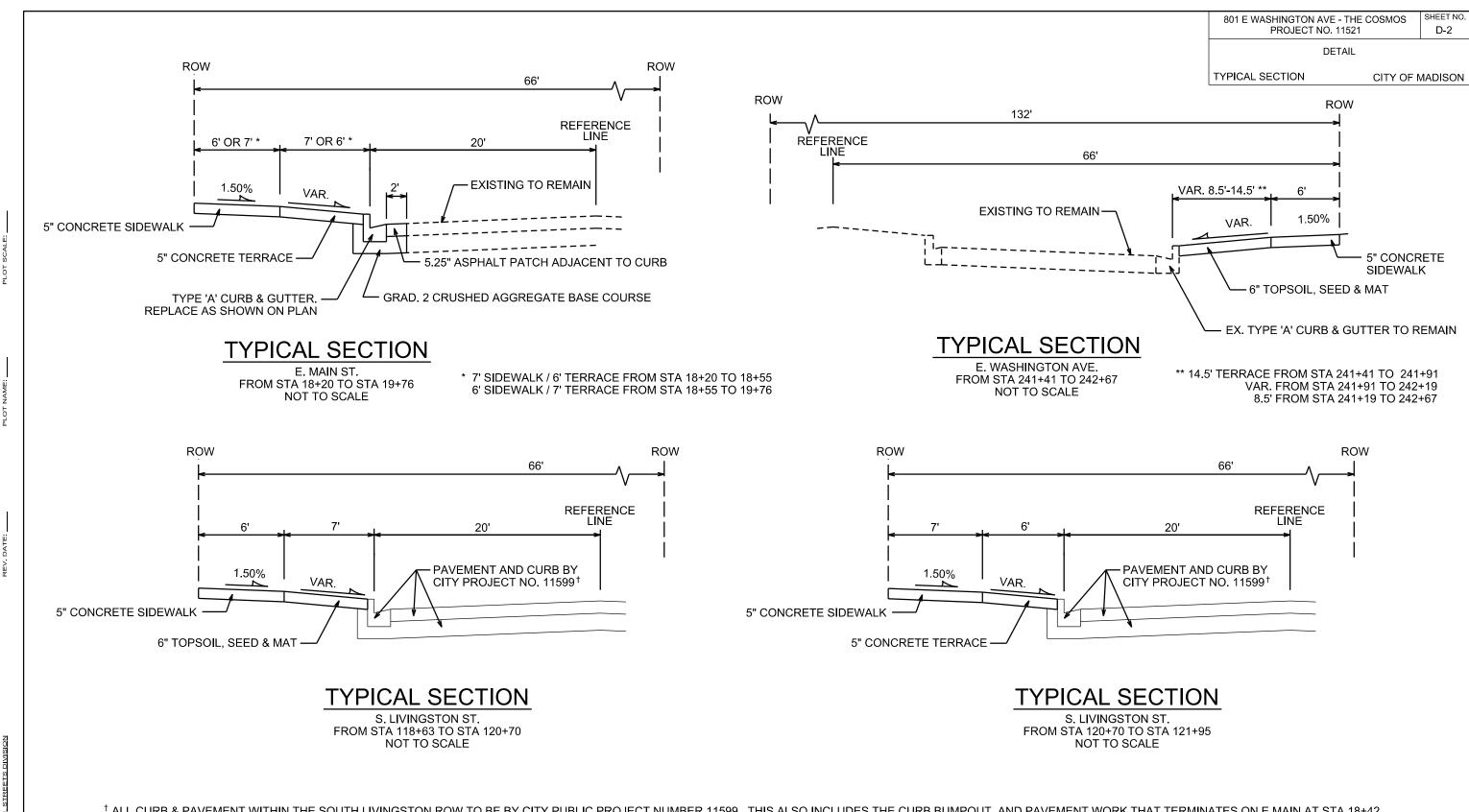
801 E WASHINGTON AVE - THE COSMOS PROJECT NO. 11521

SHEET NO. D-1

DETAIL

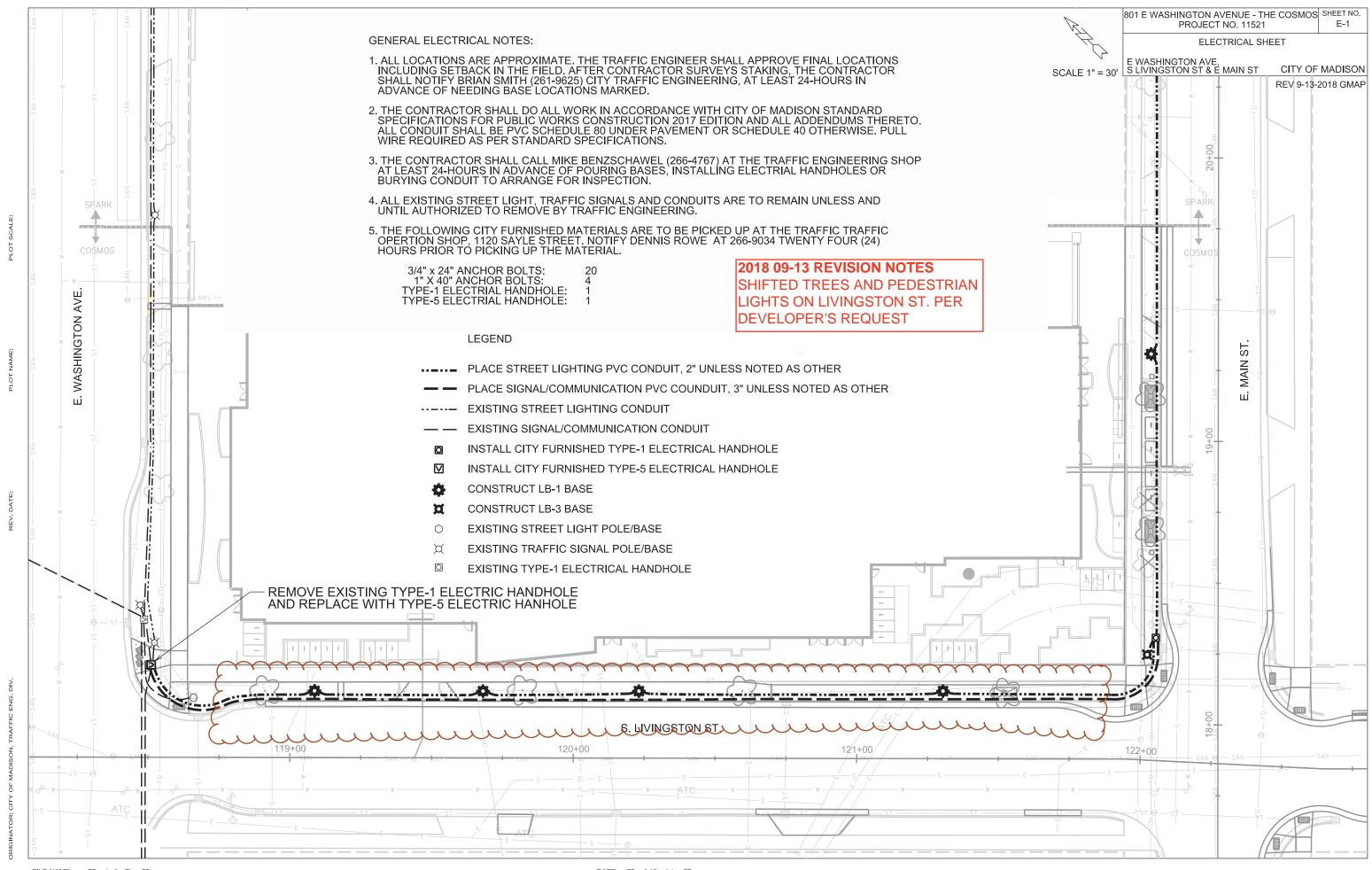
STANDARD NOTES AND COMMENTS

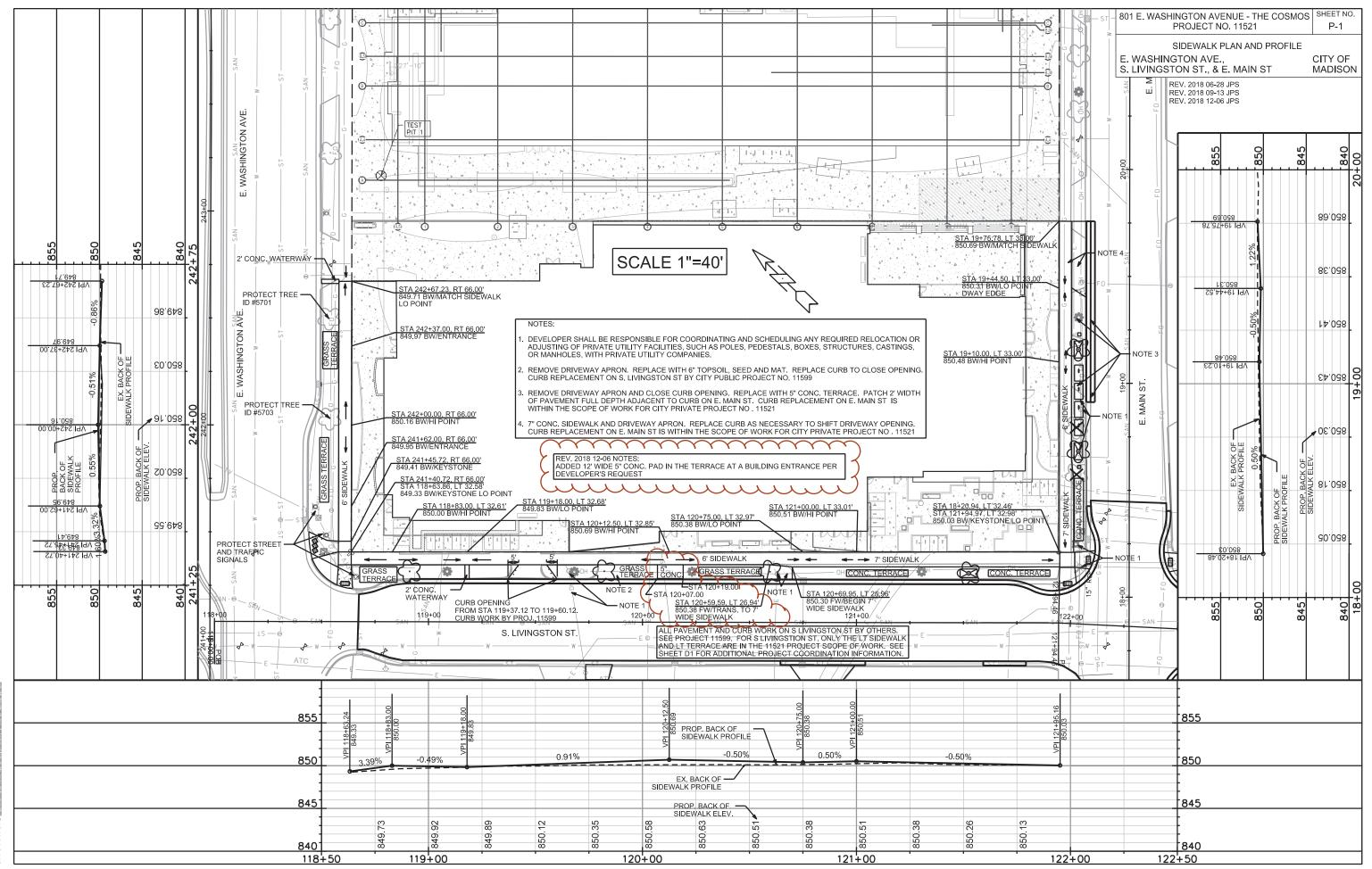
CITY OF MADISON

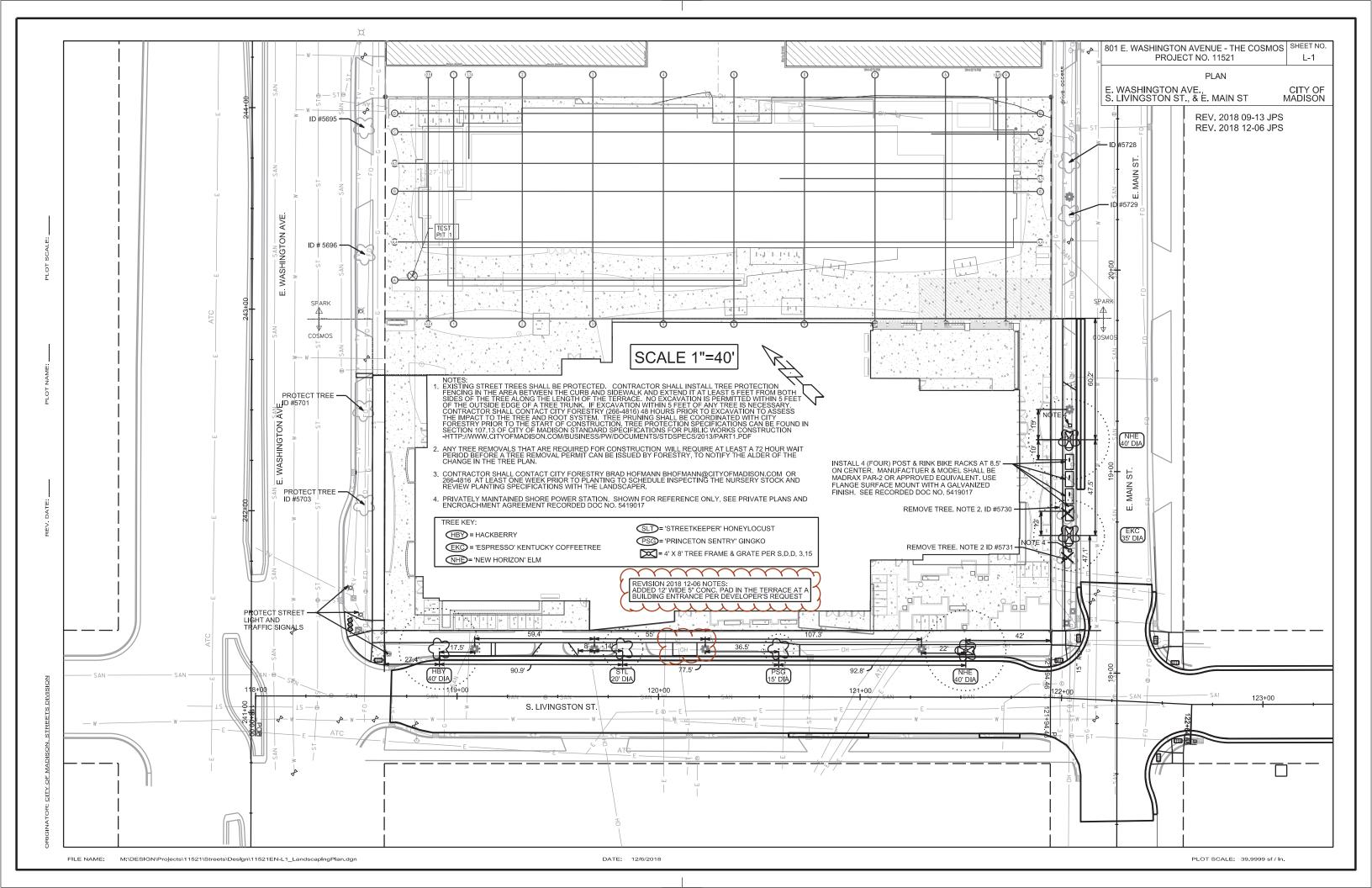


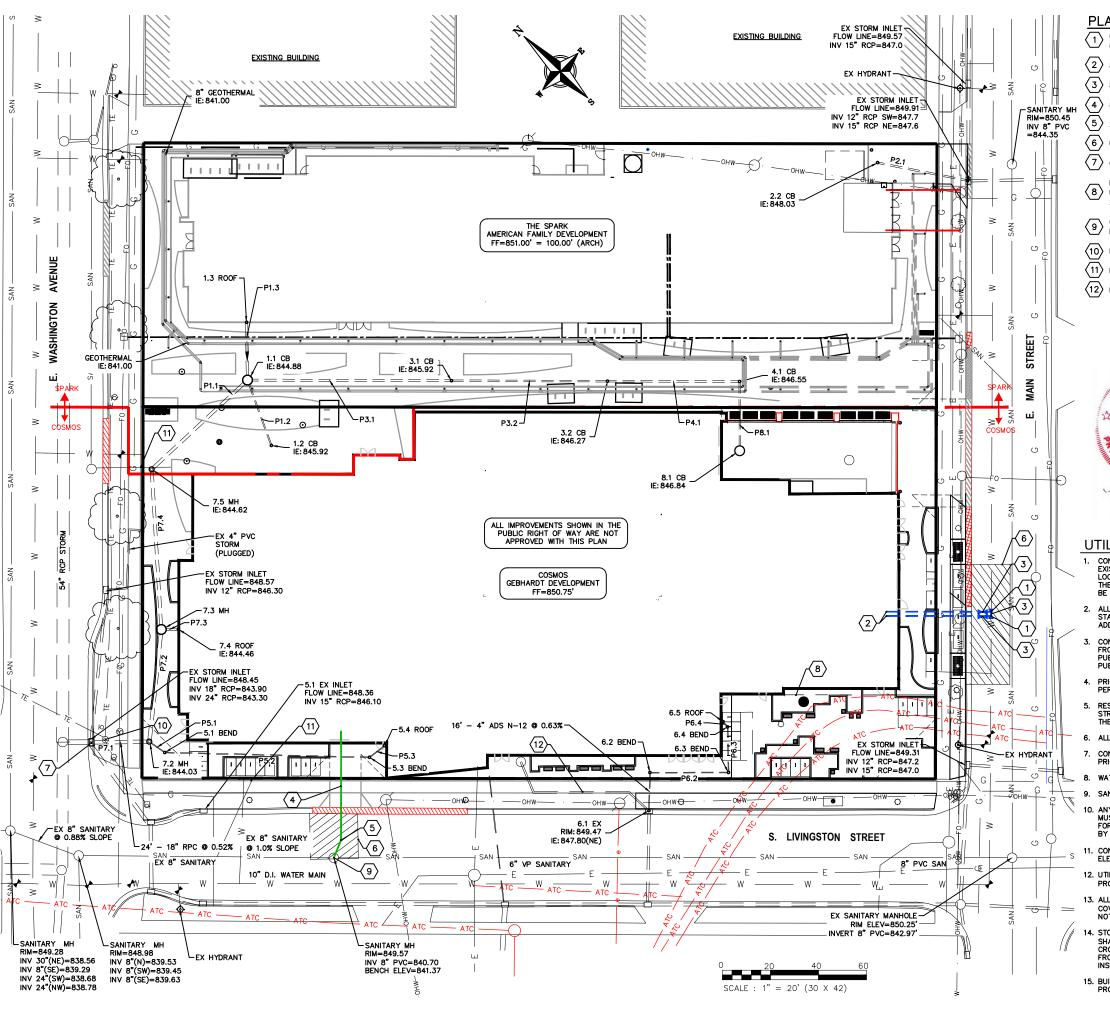
[†] ALL CURB & PAVEMENT WITHIN THE SOUTH LIVINGSTON ROW TO BE BY CITY PUBLIC PROJECT NUMBER 11599. THIS ALSO INCLUDES THE CURB BUMPOUT AND PAVEMENT WORK THAT TERMINATES ON E MAIN AT STA 18+42. SEE SHEET D1 FOR ADDITIONAL PROJECT COORDINATION INFORMATION.

FARTHER DOWN E. MAIN ST., THE CURB FROM STA 18+90 TO STA 19+75 TO BE COMPLETED BY PROJECT NO. 11521









PLAN KEY

- CONNECT TO EXISTING WATER MAIN WITH 8"X8"X8" CUT-IN TEE.
 COORDINATE INSTALLATION WITH MADISON WATER UTILITY
 - 2 8" WATER SERVICE
- 3 8" VALVE
- 4 8" SANITARY LATERAL @ 0.52% MIN. SLOPE
- (5) 22.5° BEND
- (6) UTILITY PATCH PER CITY REQUIREMENTS
- (7) CONNECT TO EXISTING STORM SEWER INLET PER CITY STANDARDS
- 8 EXCEPTION 10: 35'X85' PERPETUAL RIGHT AND EASEMENT FOR UNDERGROUND ELECTRIC TRANSMISSION AND DISTRIBUTION IN DOC. NO. 2070527.
- 9 CONNECT TO EX SANITARY MANHOLE PER CITY REQUIREMENTS, INVERT=841.40
- (10) INSTALL STORM UNDER TRAFFIC ENGINEERING VAULT
- (11) EXISTING SANITARY LATERAL PLUGGED AT PROPERTY LINE
- (12) REMOVE EXISTING STORM SEWER



6411 Mineral Point Road Madison, WI 53705 (608) 276 - 9200



818 N Meadowbrook Ln Waunakee, WI 53597 (608) 849-9378



UTILITY NOTES

- CONTRACTOR SHALL CALL DIGGERS HOTLINE PRIOR TO ANY CONSTRUCTION. ALL EXISTING UTILITIES SHOWN ON THE PLAN ARE APPROXIMATE AND WERE FIELD LOCATED FROM GROUND MARKING OR BASED OFF OF CITY UTILITY RECORDS. THE LOCATIONS ARE SHOWN FOR INFORMATIONAL PURPOSES ONLY AND SHOULD BE FIELD VERIFIED PRIOR TO CONSTRUCTION.
- 2. ALL SITE UTILITY WORK SHALL BE DONE IN ACCORDANCE WITH THE CITY STANDARD SPECIFICATIONS FOR PUBLIC WORKS CONSTRUCTION, LATEST ADDITION
- CONTRACTOR SHALL OBTAIN ALL NECESSARY PLUGGING/CONNECTION PERMITS
 FROM THE CITY PRIOR TO ANY UTILITY WORK. CONTRACTOR TO NOTIFY THE
 PUBLIC WORKS DEPARTMENT A MINIMUM OF 48 HOURS BEFORE CONNECTING TO
 PUBLIC UTILITIES.
- 4. PRIOR TO CONSTRUCTION, CONTRACTOR SHALL OBTAIN A STREET OPENING PERMIT FOR ANY WORK TO BE DONE WITHIN THE RIGHT-OF-WAY.
- 5. RESTORATION OF PAVEMENT, CURB & GUTTER, AND SIDEWALK WITHIN THE STREET RIGHT OF WAY IS CONSIDERED INCIDENTAL AND SHALL BE INCLUDED IN THE COST OF THE UNDERGROUND IMPROVEMENTS.
- ALL STORM SEWER PIPE TO BE SDR-35 PVC OR SCHEDULE 40 PVC AS NOTED.
- CONTRACTOR SHALL CONFIRM CONNECTION ELEVATION GRADES OF ALL PIPES PRIOR TO BEGINNING CONSTRUCTION.
- 8. WATER MAIN SHALL BE DUCTILE IRON, CLASS 52.
- . SANITARY SEWER SERVICES SHALL BE SDR-35 PVC.
- 10. ANY PERSON WHO INSTALLS A NONCONDUCTIVE WATER OR SEWER LATERAL MUST ALSO INSTALL A LOCATION WIRE OR OTHER EQUALLY EFFECTIVE MEANS FOR MARKING THE LOCATION OF THE LATERAL. METHOD SHALL BE APPROVED BY THE CITY.
- 11. CONTRACTOR TO COORDINATE NEW, RELOCATED AND/OR ABANDONED GAS, ELECTRIC, TELEPHONE, AND CABLE WITH APPROPRIATE UTILITY COMPANIES.
- 12. UTILITIES SERVING PROPOSED BUILDINGS SHALL BE STUBBED INTO THE PROPOSED BUILDING(S) A MIN. OF 5^{\prime} AND STAKED.
- 13. ALL WATER MAIN PIPE AND FITTINGS SHALL BE INSTALLED TO A MIN. DEPTH OF COVER OF 6.5'. AFTER REGRADING, EXISTING WATER MAIN PIPE WHICH DOES NOT MEET THIS REQUIREMENT SHALL BE INSULATED.
- 14. STORM SEWERS WHICH CROSS AN ACTIVE SEWER OR WATER MAIN OR LATERAL SHALL HAVE A MINIMUM CLEAR VERTICAL CLEARANCE OF THREE (3) FEET. CROSSINGS WITH LESSER VERTICAL CLEARANCE SHALL BE PROTECTED FROM FROST DAMAGE BY PLACEMENT OF 2—INCH THICK POLYSTYRENE BOARD INSULATION.
- 15. BUILDING PLUMBER SHALL VERIFY SIZE, SLOPE, AND EXACT LOCATION OF PROPOSED SANITARY LATERALS AND WATER SERVICES PRIOR TO INSTALLATION.

PROJECT INFORMATION

THE COSMOS

811 E WASHINGTON AVE MADISON, WI



ISSUANCE AND REVISIONS

City Plan

DATE DESCRIPTION

SHEET INFORMATION

PROJECT MANAGER	RJ
PROJECT NUMBER	1249
DATE	8/1/17

UTILITY PLAN

C400